Accredited



# GCSE (9–1) Geography B (Geography for Enquiring Minds) J384/01 Our Natural World Sample Resource Booklet

Time allowed: 1 hour 15 minutes

### INFORMATION FOR CANDIDATES

Oxford Cambridge and RSA

- The questions tell you which resources you need to use.
- This document consists of **12** pages. Any blank pages are indicated.

### INSTRUCTION TO EXAMS OFFICER/INVIGILATOR

• Do not send this Resource Booklet for marking, it should be retained in the centre or recycled. Please contact OCR Copyright should you wish to re-use this document.

### CONTENTS OF THE RESOURCE BOOKLET

- Fig.1 A GIS map showing earthquake hazard distribution
- Fig. 2 An OS map extract showing part of the South coast of England
- Fig. 3 A hot desert climate graph
- Fig. 4 A photograph a student has taken on a fieldtrip
- Fig. 5 Photograph of groyne at Sheringham
- Fig. 6 A diagram showing how to measure the depth from the top of the groyne to the beach sediment
- Fig. 7 A graph of the depth from the top of the groyne to the beach sediment

## **BLANK PAGE**

#### ARCTIC OCEAN North American Plate 0 Eurasian Plate Eurasian $\bigcirc$ Plate 0 Juan de Fuca fic Plate Pacific Arabian Plate 00 Plate С NORTH C African Philippine PACIFIC OCEAN Indian Caribbean Plate Plate Codos Plate ን Plate Plate African Plate Pacific Nazca South Plate Indo-Australia Plate SOUTH ATLANTIC OCEAN American Plate C Plate SOUTH PACIFIC OCEAN ()Pacific Scotia Plate Plate SOUTHERN OCEAN Antarctic Plate Antarctic SOUTHERN OCEAN Ò 1000 Plate km Key Earthquake magnitude · 2.50 - 3.37 3.38 – 4.25 • 4.26 - 5.13 9.14 – 6.01 6.02 - 6.90 Earth's Tectonic Plates

### Fig.1 – A Geographical Information System (GIS) map showing earthquake hazard distribution





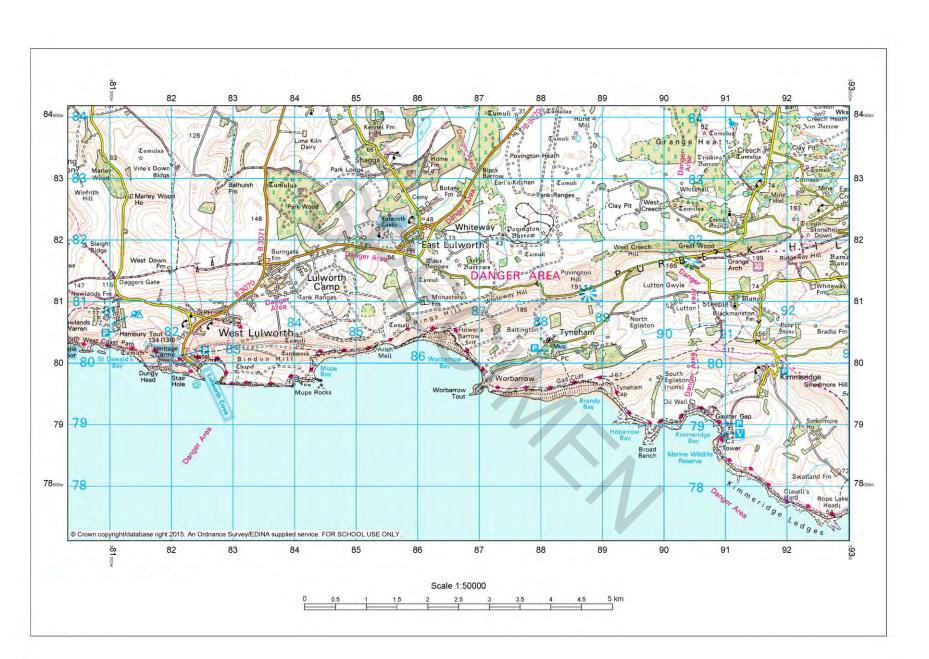


Fig. N Т An OS map extract showing part of the South coast of England.

4

### Communications

DADS AND PA	THS VOIE	S DE COMMUNICATION	STRASSEN UND WEGE
ervice	M1 Elevated	Not necessarily rights o	fway
S	A	Motorway (dual carriagev	wayi
lunction number	En Viaduc Erhöht	échangeur numéroté	parées) avec aire de service et
Unfenced	Dual carriageway	Autobahn (zweibahnig) n sowie Nummer der Ansc	it Servicestation und Anschlussstelle hlussstelle
		Primary Route	Primary routes form a network of
A 470	Chaussées séparées Zweibahnige Strass	Itinéraire principal Fernstrasse	recommended through routes which complement the motorway system
Sans clóture	Footbridge	Main road	
A 493	Passerelle Fussgängerbrücke	Route principale Hauptstrasse	
		<ul> <li>Road under construction Route en construction Strasse im Bau</li> </ul>	
Nicht eingezäunt	_	Considering and	
B 4518		Route secondaire Nebenstrasse	
A 855	B B B B B B B B B B B B B B B B B B B	Narrow road with passing Route atroite avec voies Enge Strasse mit Auswei	de dépassement
Pont		Road generally more than Route généralement de p	
Br	ücke	Strasse, im allg.über 4m	breit
	_	<ul> <li>Road generally less than Route généralement de r Strasse, im allg.unter 4m</li> </ul>	noins de 4m de largeur
		Other road, drive or track	
		Autre route, allée ou sent	tier
		Sonstige Strasse, Zufahr	t oder Feldweg
		Path Sentier	Fusaweg
*	*		% (1 in 5), 14% to 20% (1 in 7 to 1 in 5) 1 pour 5), 14% à 20% (1 pour 7 à 1 pour 5) 14% bis 20%
-		Gates Road tun Barrières Tunnel ro Schranken Strassen	utier
		Ferry (passenger) Fer	ry (vehicle)

#### **Tourist Information**

TOURIST INFORMATION	RENSEIGNEMENTS TOURISTIQUES	TOURISTENINFORMATION

34	Viewpoint Point de vue Aussichtspunkt
M	Visitor centre Centre pour visiteurs Besucherzentrum

Walks / Trails

Promenades Wanderwege Nature reserve Réserve naturelle Naturschutzgebiet

Parking Parking Parkplatz

Garden Jardin Garten

Youth hostel Auberge de jeunesse Jugendherberge

Golf course or links Terrain de golf Golfplatz

2

1

P

۸

٢

A	Camp site/caravan site Terrain de camping/Terrain pour caravanes Campingplatz/Wohnwagenplatz
	Selected places of tourist interest Endroits d'un intérêt touristique particulier Ausgewählter Platz von touristischem Interesse

- Information centre, all year / seasonal Office de tourisme, ouvert toute l'année / en saison Informationsbûro, ganzjâhrig / saisonal
- Picnic site Emplacement de pique-nique Picknickplatz
- PuB Park & Ride, all year / seasonal Parking et navette, ouvert toute l'année / en saison Park & Ride, ganzjährig / saisonal
- C C Telephone, public / roadside assistance Téléphone, public/ borne d'appel d'urgence Telefon, öffentlich / Notrufsäule
- Recreation / leisure / sports centre Centre de détente / loisirs / sports Erholungs- / Freizeit- / Sportzentrum
- World Heritage site/area Site du Patrimoine Mondial Welterbestätte

#### General Information LAND FEATURES Cutting, embankment Landfill site or slag/spoil heap -Electricity transmission line (pylons shown at standard spacing) Coniferous wood p ruin Non-coniferous wood Pipe line larrow indicates direction of flowi -> --> Mixed wood Buildings Important building (selected) Orchard -Bus or coach station 0 Park or ornamental ground Glass Structure Heliport 0 0 Forestry Commission land Current or former place of worship; with tower with spire, minaret or dome -62 National Trust-always open + Place of worship National Trust-limited access, observe local signs Triangulation pillar 20 Mast T National Trust for Scotland -always open 8 Ť Ť. Wind pump, wind turbine ¥ Windmill with or without sails National Trust for Scotland -limited access, observe local sign 00 + Graticule intersection at 5' intervals

#### WATER FEATURES Contour values in takes are in metres

Marsh or salting	Slopes	Cliff	High water mark.
Towpath Lock	Ford	Hat rock	Low water mail
Aqueduct	idal limit Dunes	1 Lighthouse	(disused) A Beacon Shingle
Canal (dry)		Mud	- CALLER AND AND

#### HEIGHTS

144	Contours are at 10 metres vertical interval Heights are to the nearest metre above mean sea level	Surface heights are to the nearest metre above mean sea level. Where two heights are shown, the first is the height of the natural ground in the location of the triangulation pillar, and the second (in brackets; to a separate point which is the highest natural summit.
		wateral summer.

#### ABBREVIATIONS See our website for full list

CH	Clubhouse	CG	Cattle grid
PH	Public house	Ρ	Post office
PC	Public convenience (in rural area)	MP	Milepost
TH	Town hall, Guildhall or equivalent	MS.	Milestone

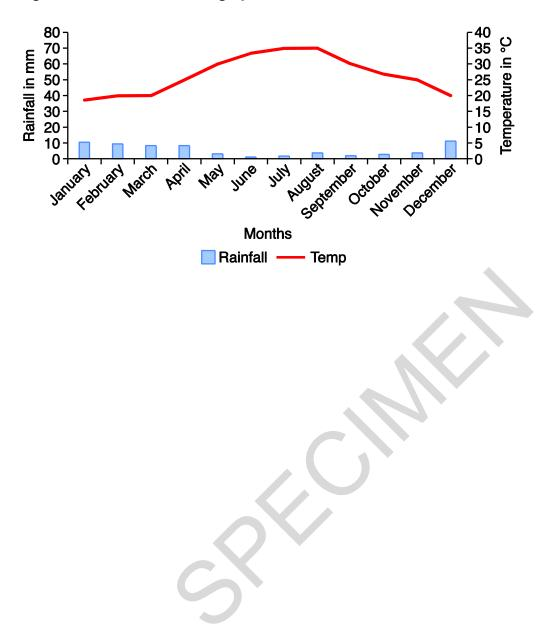
#### ARCHAEOLOGICAL AND HISTORICAL INFORMATION

+ Site of antiquity VILLA Roman A Battlefield (with date)

Information provided by English Heritage for England and the Royal Commissions on the Ancient and Historical Monuments for Scotland and Wales

#### ROCK FEATURES

Fig. 3 – A hot desert climate graph



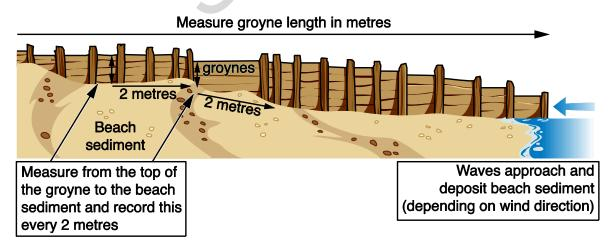


## Fig. 4 – A photograph a student has taken on a fieldtrip

### Fig. 5 – Photograph of groyne at Sheringham



Fig. 6 – A diagram showing how to measure the depth from the top of the groyne to the beach sediment



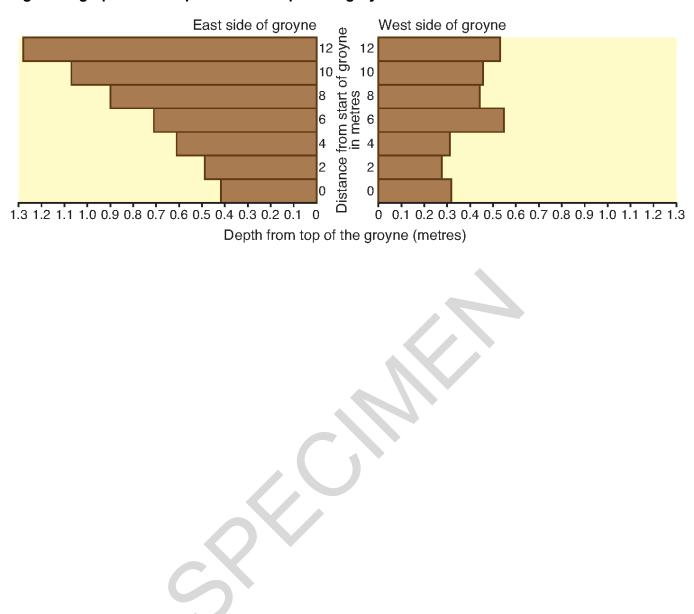



Fig. 7 – A graph of the depth from the top of the groyne to the beach sediment

### **BLANK PAGE**

## **BLANK PAGE**

### **BLANK PAGE**



Copyright Information:

Fig. 2: OS map extract showing part of the South coast of England © Crown copyright (2015) Ordnance Survey (100043707) Fig. 4: Photo of Pennard Pill, S Wales © ARGO Images. Image supplied by Alamy, www.alamy.com

OCR is committed to seeking permission to reproduce all third-party content that it uses in the assessment materials. OCR has attempted to identify and contact all copyright holders whose work is used in this paper. To avoid the issue of disclosure of answer-related information to candidates, all copyright acknowledgements are reproduced in the OCR Copyright Acknowledgements booklet. This is produced for each series of examinations and is freely available to download from our public website (www.ocr.org.uk) after the live examination series.

If OCR has unwittingly failed to correctly acknowledge or clear any third-party content in this assessment material, OCR will be happy to correct its mistake at the earliest possible opportunity.

For queries or further information please contact the Copyright Team, First Floor, 9 Hills Road, Cambridge CB2 1GE.

OCR is part of the Cambridge Assessment Group; Cambridge Assessment is the brand name of University of Cambridge Local Examinations Syndicate (UCLES), which is itself a department of the University of Cambridge.